Terrestrial Interferometric Radar Observations of Terra Meridiani and Isidis

Kristopher Larsen

Albert F.C. Haldemann

Raymond F. Jurgens

Raymond E. Arvidson

Marty A. Slade

Washington University

Jet Propulsion Laboratory

Jet Propulsion Laboratory

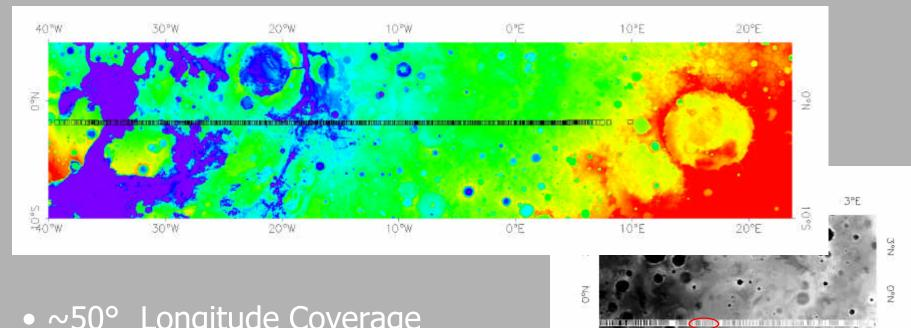
Washington University

Jet Propulsion Laboratory

Overview

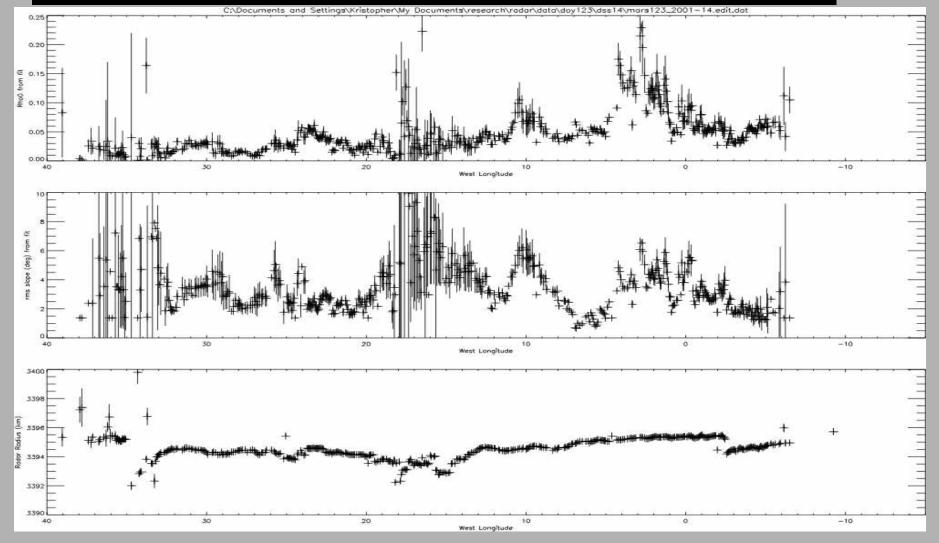
<u>Date</u>	<u>DoY</u>	<u>Lat.</u>	Rise Lon.	Set Lon.	Region
3 May 2001	123	-1.825	320.9	35.2	T. Med.
17 June 2001	168	3.625	257.0	297.3	Isidis
14 July 2001	195	7.181	345.9	23.7	T. Med

May 3, 2001

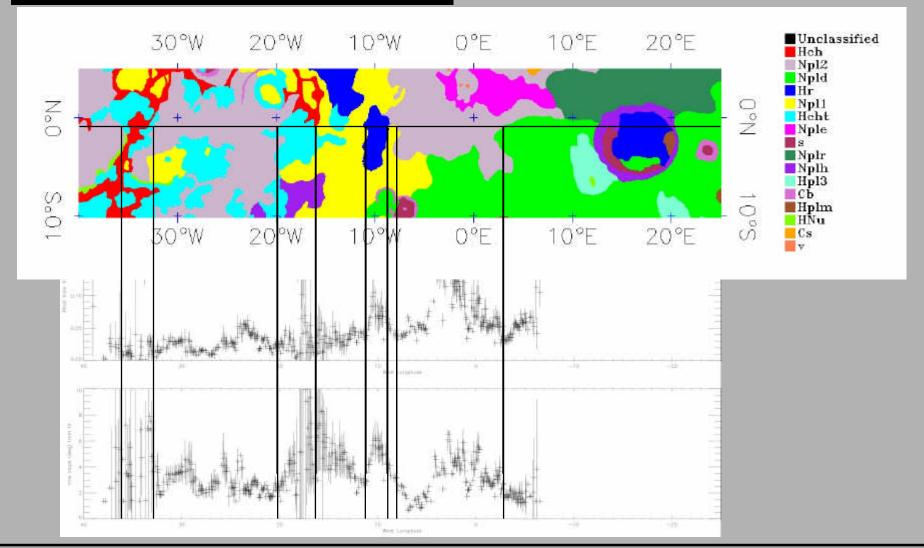


- ~50° Longitude Coverage at 1.8° South
- Crosses Terra Meridiani and proposed MER landing site

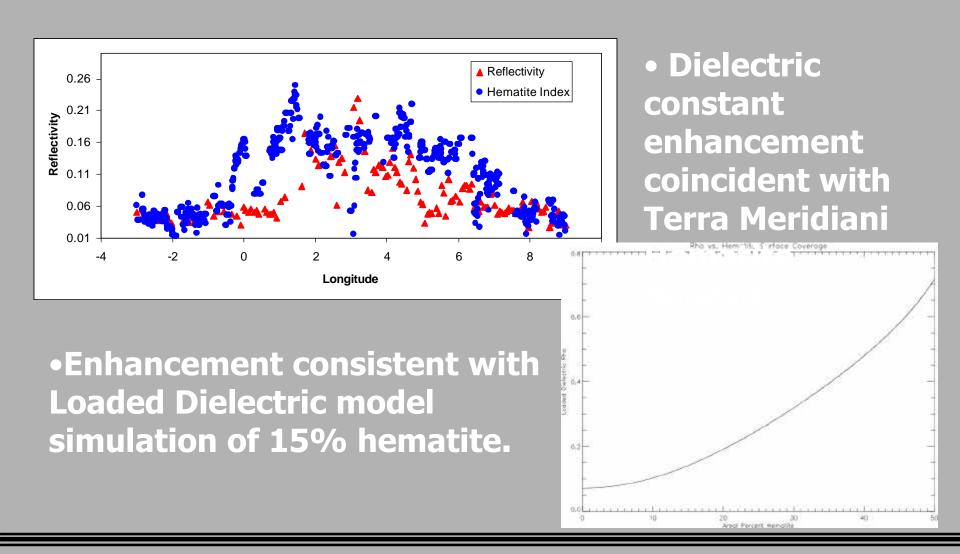
DSS-14 Sub-Radar Track Profile



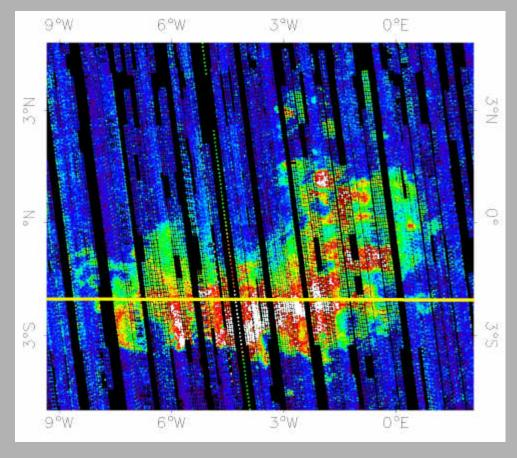
Radar vs. Geology



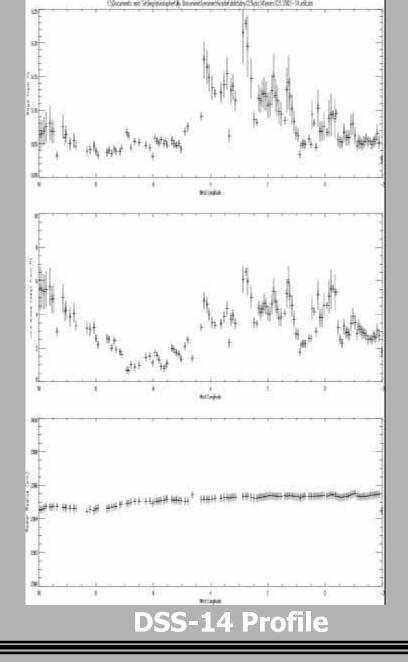
Reflectivity Enhancement



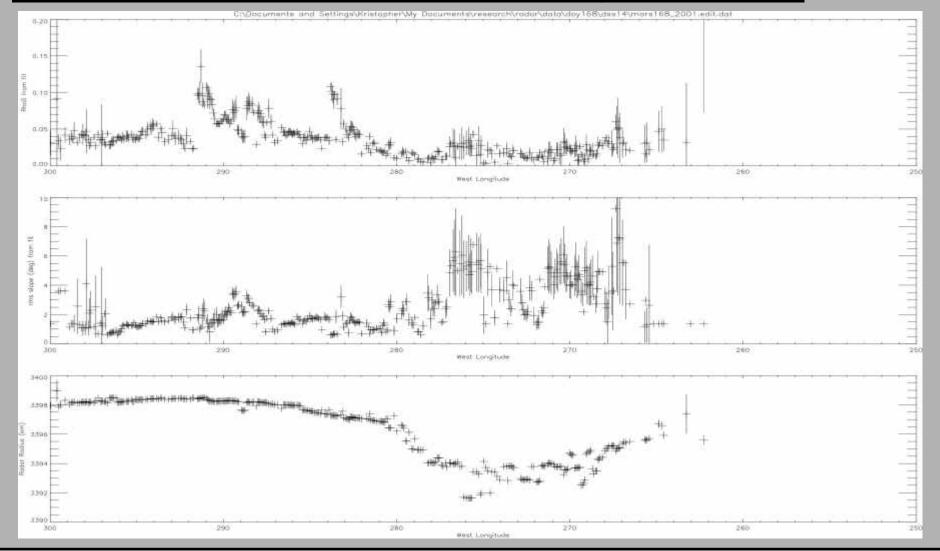
Reflectivity Enhancement



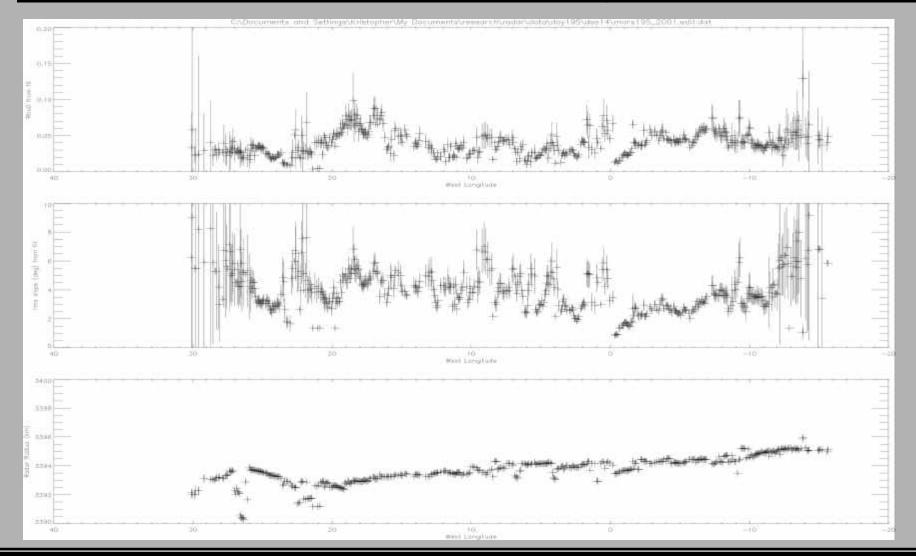
TES Hematite Index



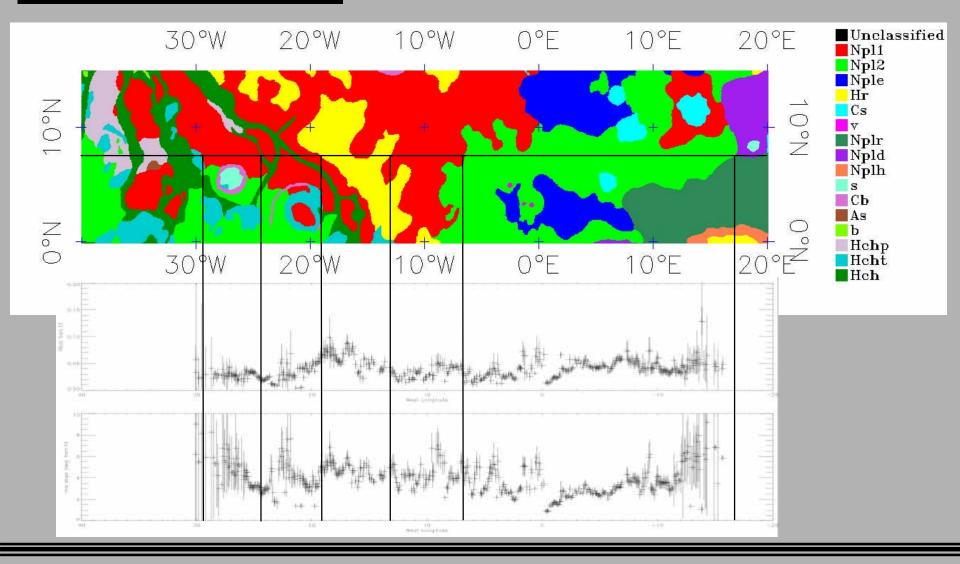
DSS-14 Sub-Radar Track Profile: Isidis



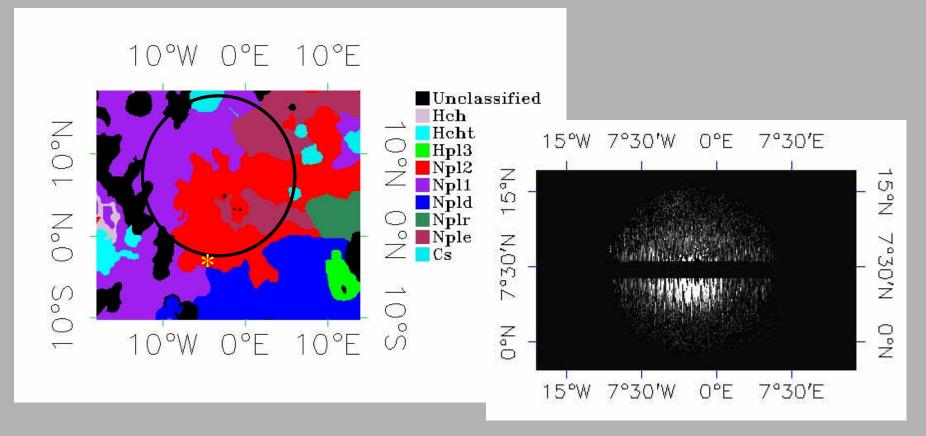
DSS-14 Sub-Radar Track Profile: N Meridiani



July 14, 2001



July 14, 2001 Bistatic Mapping



Correlation of geologic units with radar backscatter. The * is the approximate location of the Terra Meridiani Landing Site.

July 14, 2001 Bistatic Mapping

